

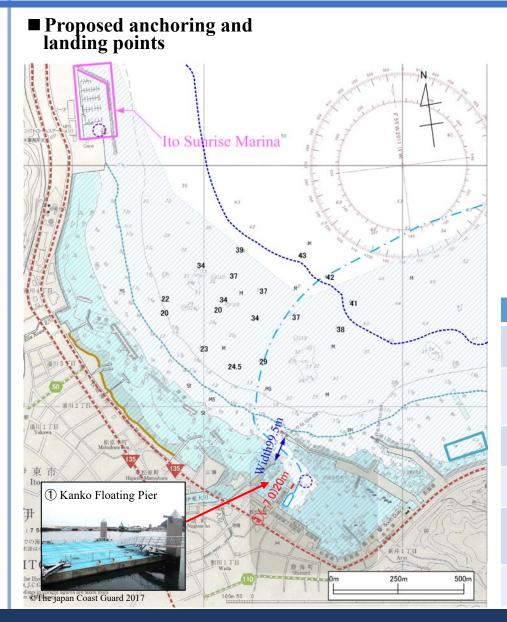
Photo: Ito Tourist Association official website

1. Location of Ito Port



Map: Google Maps

2. Overview of Ito Port



	Legends	
()	Tender boats' turning around area	
	Wharf for boat to anchor	
No	National Highway	
- No -	Prefectural Highway	
	Beach	
	Width of harbor entrance	
	Depth contour: 10m depth	
	Depth contour: 40m depth (Roughly determined area usable for anchoring)	%May not be available if the
	Area for common fishery	schedule overlaps with cargo
	Private marina	handling and other operations of Tokai Kisen

Item	Outline
Mooring facilities	[1] Kanko Floating Pier]7.0m water depth and 20m length
Calmness (Limiting wave height: 0.5m)	1)-
Nautical condition	Open sea: Around 95% occurrence rate of 0.1m or lower waves
Use of land behind	(1) has enough space for parking
Time required to major tourist attractions	 Approx. 26 mins to Izukogen highlands area by car Approx. 20 mins to Mt. Omuro by car
Impact on fishery	Those involved in fishery are cooperativeNo fixed netting

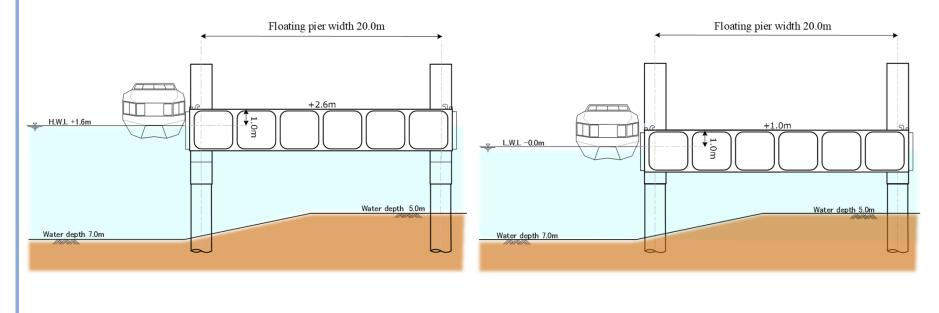
3. Major Mooring Facility

(1) Kanko Floating Pier

Item	Outline
Berth size	 [① Kanko Floating Pier] Water depth: 7.0m; and Total length: 20m Crown height: H.W.L. +1.1m approx. 1.0m L.W.L0.5m approx. 1.0m Floating pier width 20m

 \bigcirc When it is H.W.L.

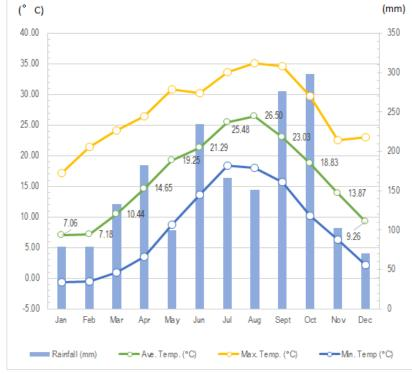
OWhen it is L.W.L.



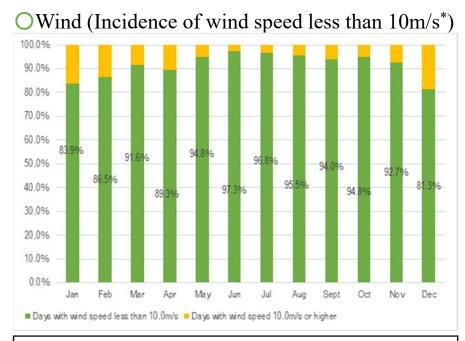
4. Ito Port Weather Conditions

Suitable Port Call Timing (Weather Condition)	March - November
Events	 Special viewing of Shuzenji Temple Garden February - March Izu Kogen Cherry Blossom Festival Mid-March – Early April Anjin Festival Fireworks August 10 Best season for Mt. Omuro Cherry Blossoms September – May

ORainfall/Temperature

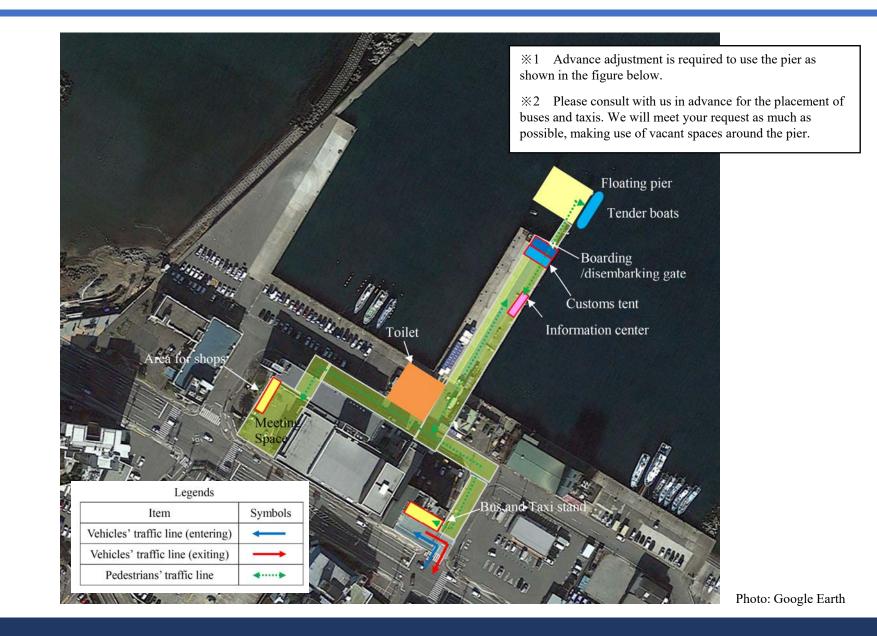


Best season for Ito Port May - November



* Incidence of days when the wind speed during the ship passage period of 8:00 to 17:00 is less than 10.0m/s based on hearings from shipping companies.

5. Flow Planning (1) (Planned use of the Kanko Floating Pier)

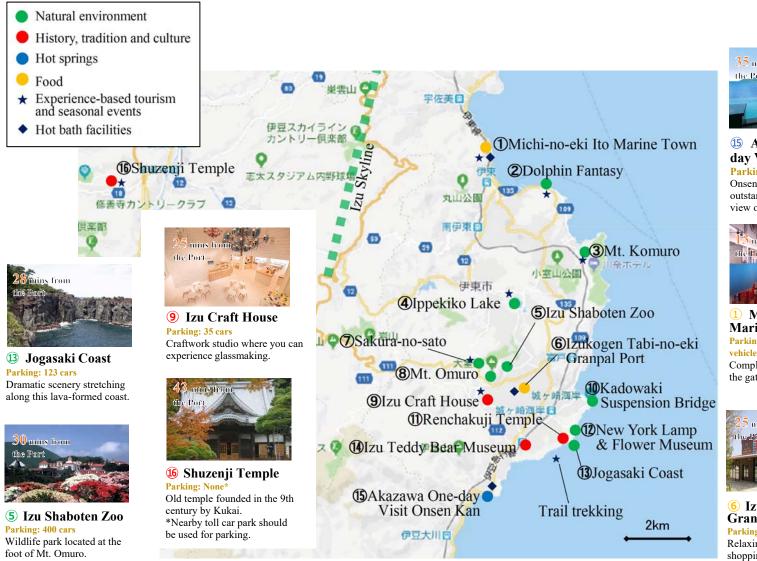


5. Flow Planning (2) (Planned use of Sunrise Marina)



Photo: Google Earth

6. Regional Tourist Resources





(**b**) Akazawa Oneday Visit Onsen Kan Parking: 160 cars Onsen facilities with an outstanding panoramic view of the Pacific.



(1) Michi-no-eki Ito Marine Town Parking: 293 cars and 14 large vehicles Complex facilities located at the gateway to Ito.



 6 Izukogen Tabi-no-eki Granpal Port
 Parking: 250 cars
 Relaxing spot for enjoying food, shopping and even foot spa.

Map: Google Maps

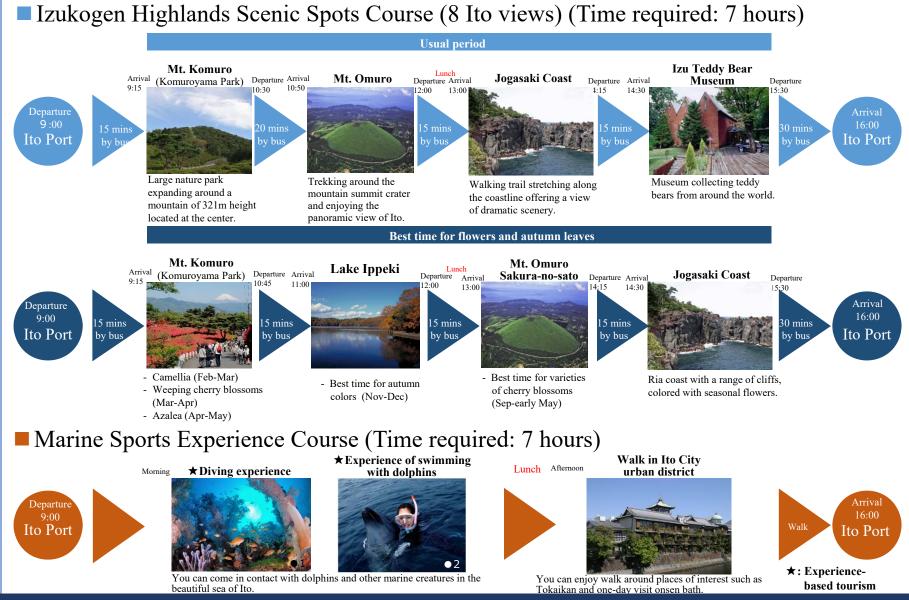
7. Optional Tour Plans ①



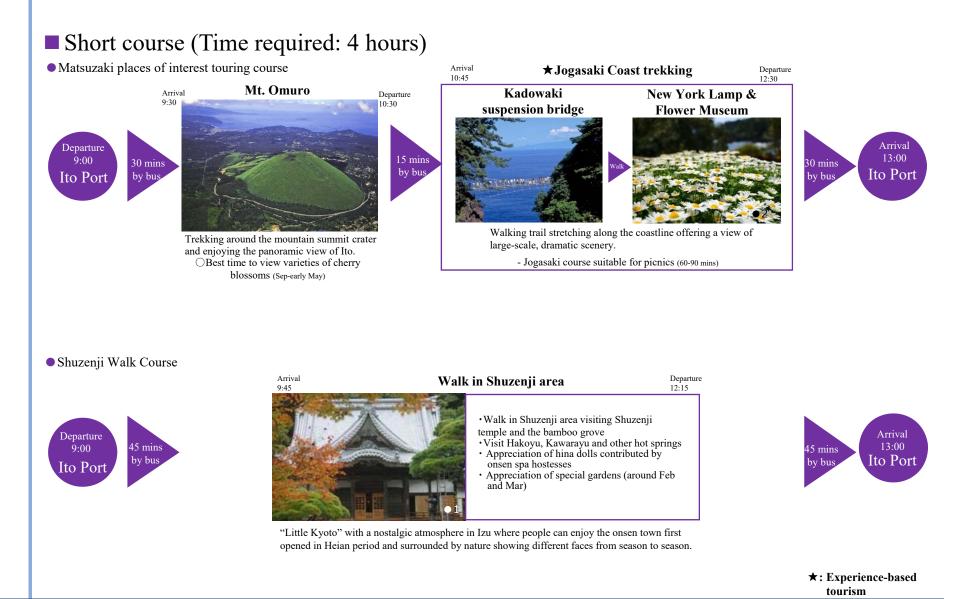
● 1: Izu City Tourist Association Shuzenji Branch ● 2: Ito Marine Town official website ● 3:Izu Shaboten Zoo

8

7. Optional Tour Plans ②



7. Optional Tour Plans ③



8. Port Area Walking Courses



(8) Ito Orange Beach Beach with coastline walking trail with an exotic atmosphere.



(4) **Tokaikan** Tourist/cultural facility depicting one of the traditional Japanese architectural styles.



⑦ Mokutaro Kinoshita Memorial Museum Valuable documents and other materials of a famous author and doctor, Mokutaro Kinoshita, are displayed.



(1) Shogetsuin Temple Ancient temple of Soto sect known also as a temple of cherry blossoms.



10 Ito-no Asaichi, morning market of the onsen town Ito Morning market opening in front of Ito station every Sunday.



Ito Park Kanzakura cherry blossoms start blooming in early February.



3 Ito Togo Memorial Museum Villa of Marshal-Admiral Heihachiro Togo where he spent his later years.

* Open only on Saturdays, Sundays, holidays and the third Tuesdays. Negotiable for other days.

